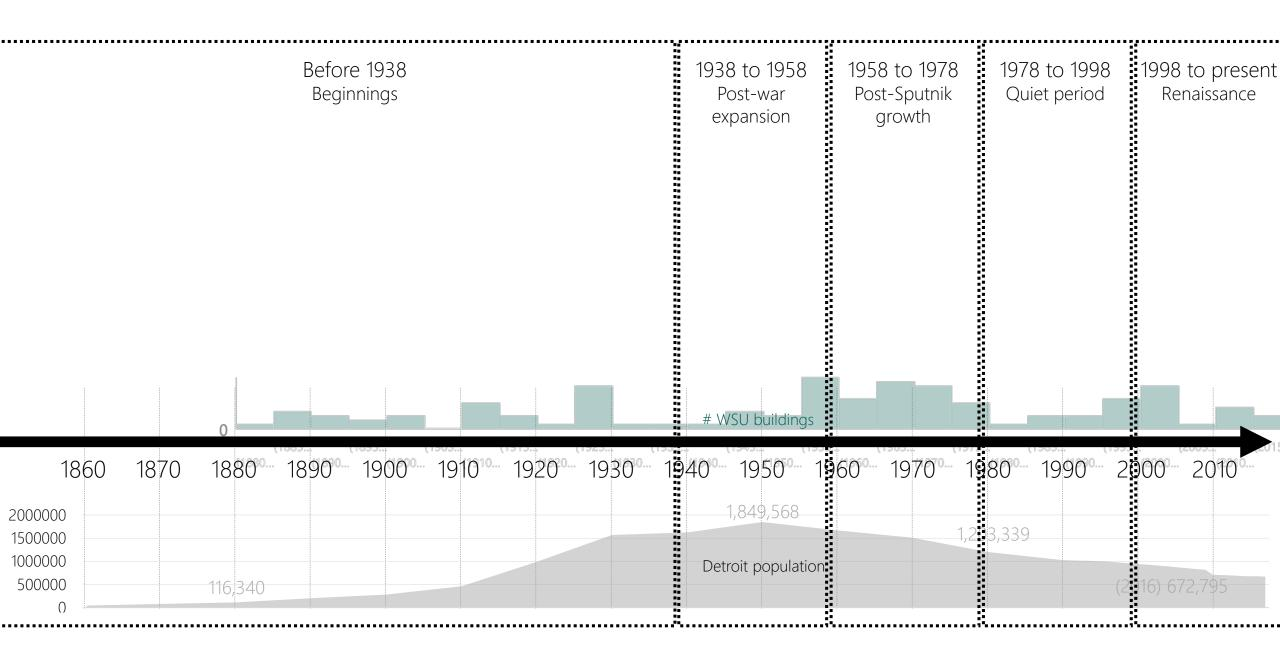


CAMPUS-WIDE SPACE ANALYSIS & MASTER PLAN February 2019

Project Schedule

	AUG	SEP	ОСТ	NOV	DEC	JAN	FEB	MAR	APR	MAY	JUN	JUL
Data gathering & analysis												
Scenarios							*					
Synthesis												
					public kickoff (12/5)		public session (2/19)	sess	olic sion n/April)	public session (May)		

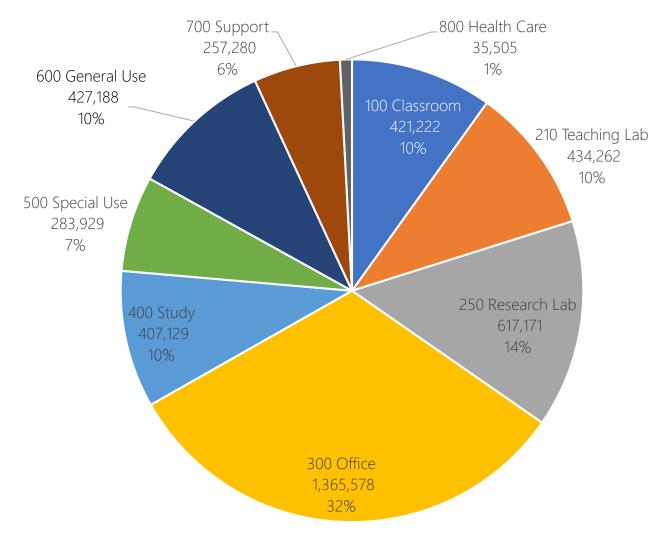
City/campus history





Space Analytics

Assignable square feet by space type

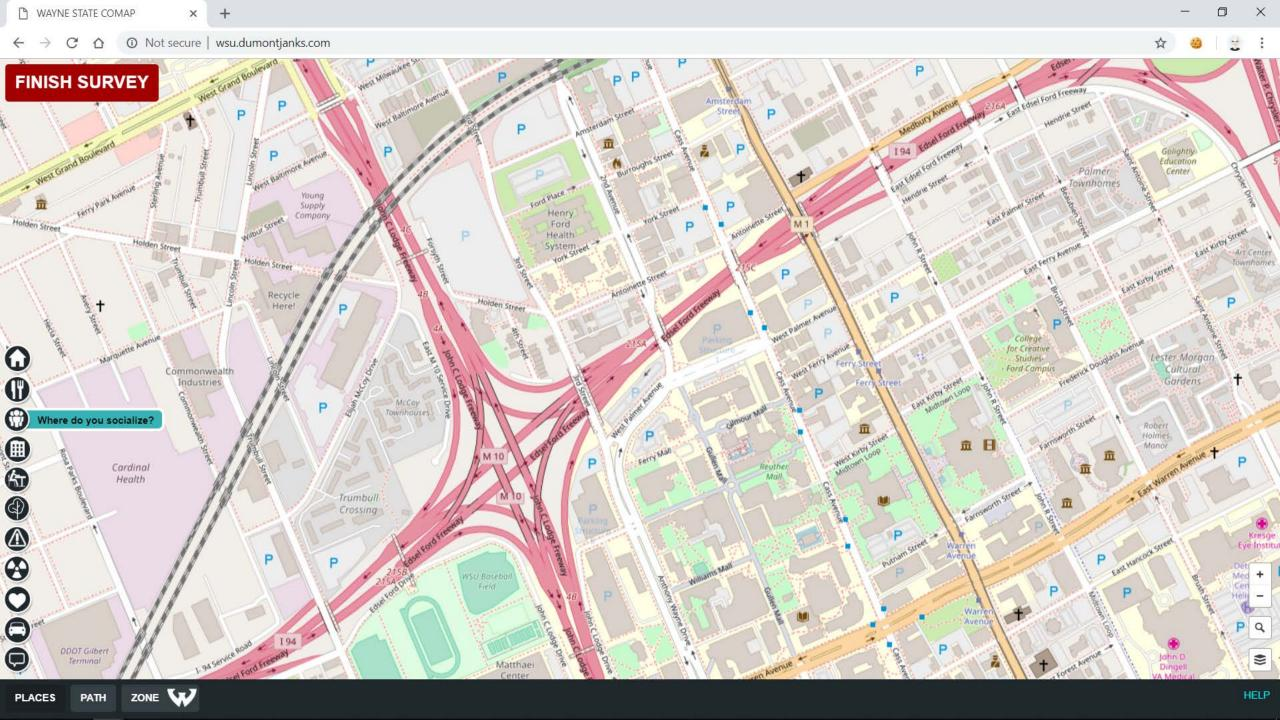


TOTAL: 4.25 million ASF

^{*}Excludes residential (FICM 900 – 1,017,000 ASF), parking (FICM 700 – 2,640,000 ASF), and unclassified space Special use facilities consist of animal quarters, athletics, demonstration space, greenhouse, media production General use facilities consist of assembly, day care, exhibition, food service, lounge, meeting room, merchandising, recreation

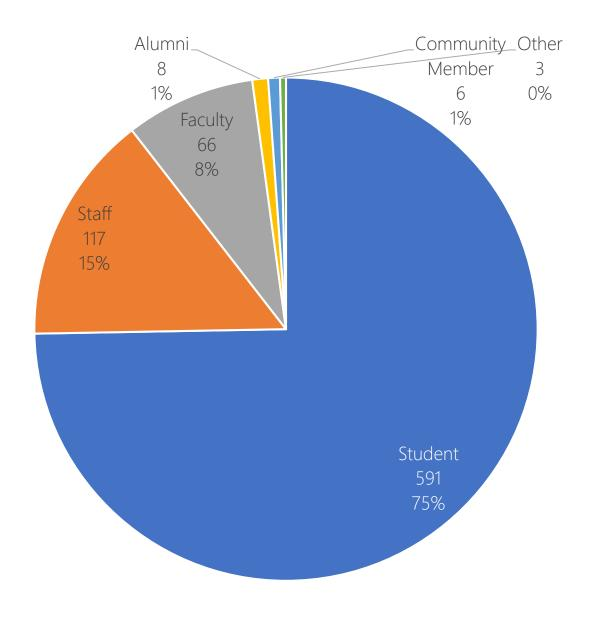


CoMap Survey



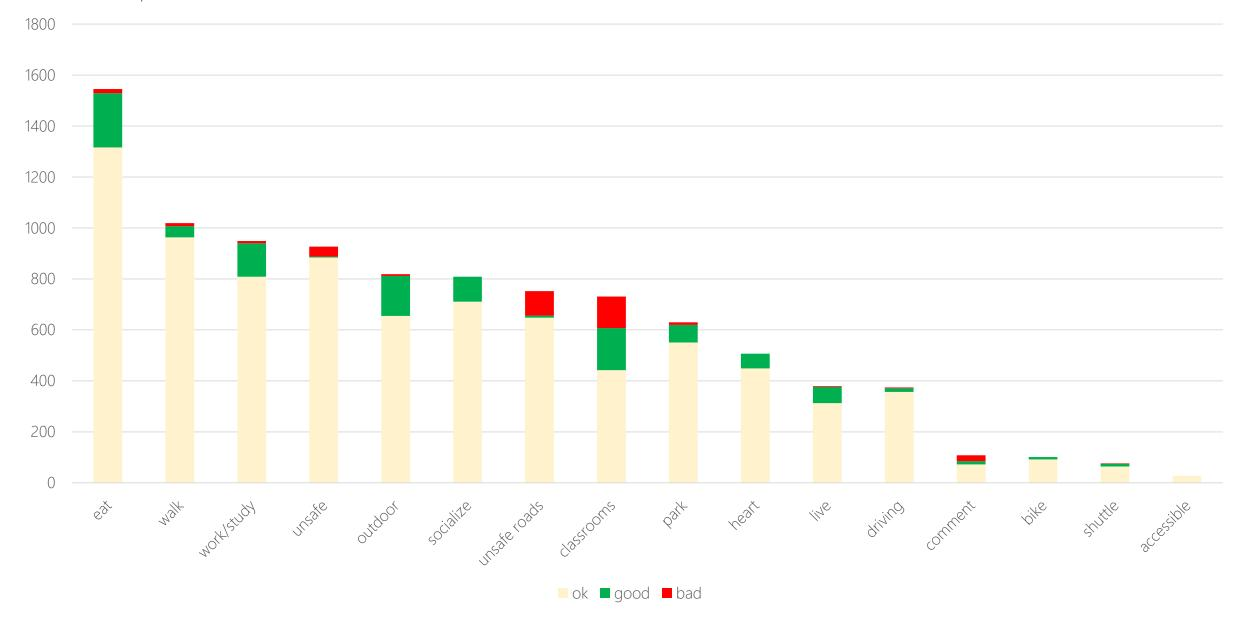
CoMap Survey Respondents

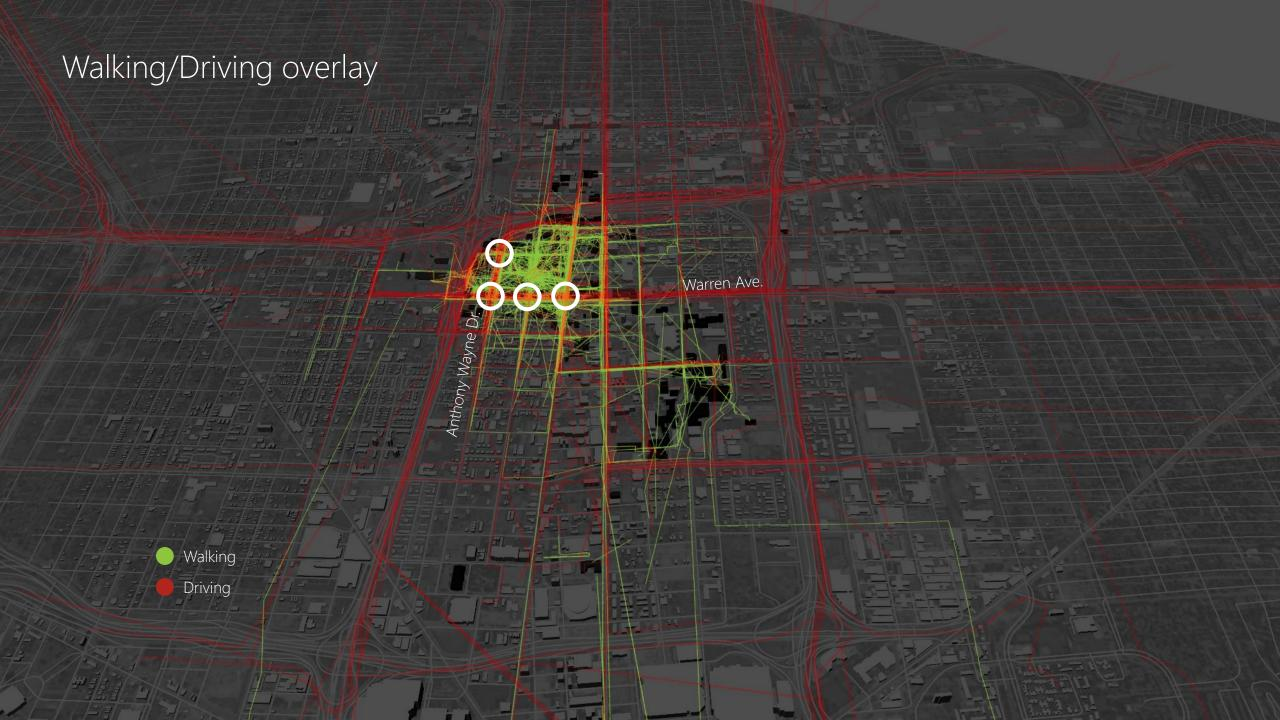
791 respondents



CoMap Survey Results

10,200 icons placed

















Next Steps



